

Agenda

- 6:00 p.m. 6:45 p.m. Registration & Open House ۲
- 6:45 p.m. 6:55 p.m. Welcome & Opening Remarks ۲
- 6:55 p.m. 7:15 p.m. Formal Presentation
- 7:15 p.m. 7:30 p.m. Questions/Answer Session & Group Exercise •
- 7:30 p.m. 8:00 p.m. Open House



#### METROPOLITAN ATLANTA RAPID TRANSIT AUTHORITY



#### CLAYTON COUNTY HIGH CAPACITY TRANSIT UPDATE

Kick Off Public Meeting Clayton State University November 17, 2016



#### **PROJECT OVERVIEW**



# Project Background

- C-TRAN started serving Clayton County in 2001
- Service discontinued in March 2010 due to lack of funding
- Continued need for transit to access jobs and services
- Connectivity to regional transit system
- Promote more economic development opportunities







# **Previous Studies**

- Countywide Comprehensive Transportation Plans (CTPs)
- Transit Service Plans
- City Comprehensive Plans
- Livable Centers Initiative (LCI) Studies
- *Clayton Extension Report* (June 2014)
- Clayton County High Capacity Transit Conceptual Planning
  Technical Memorandum (September 2014)
- *Clayton County Transit Service Plan* (April 2015)



# **Clayton County Tax Referendum**

- Approved on November 4, 2014
- One-cent sales tax to extend MARTA into the County including:
  - Bus
  - Paratransit (Mobility)
  - High Capacity Transit Service
- Bus service started in March 2015
- High Capacity Transit to be implemented in the future



**Marta** Clayton County High Capacity Transit Initiative

# **Existing Transit Service**

#### MARTA Bus Service

- 9 local routes serving Clayton County
- 16,200 average daily boardings
- Connections to MARTA Rail at College Park and East Point stations
- GRTA Xpress Service
  - 6 express routes connecting commuters to Downtown/Midtown Atlanta
  - 2,300 average daily boardings







# High Capacity Transit Initiative

- Study Purpose:
  - Analyze and evaluate a range of potential high capacity transit corridors
  - Determine a Locally Preferred Alternative (LPA)
  - Conduct environmental planning to enter into Project Development
- Deliverables:
  - Draft and Final Environmental Documents
- Schedule:
  - Study completion in 2018
  - Prepare for future phases of implementation (final design, construction)

8



**Marta** Clayton County High Capacity Transit Initiative

# What is High Capacity Service?

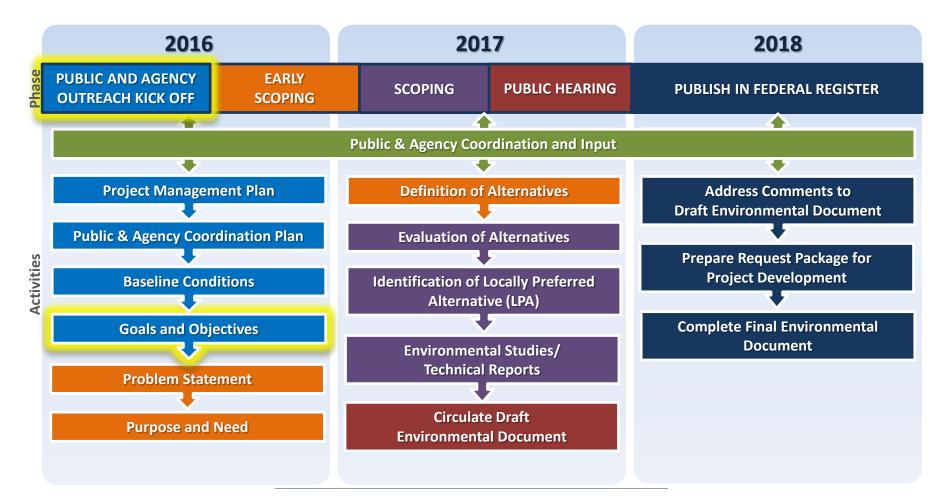
- High Capacity service features include:
  - Fixed-guideway/exclusive lanes
  - Larger transit vehicles
  - Fewer transit stops
  - More frequent service
  - Higher travel speeds
  - New transit stations with passenger amenities
- Transit technologies include:
  - Heavy rail transit (HRT)
  - Commuter rail transit (CRT)
  - Light rail transit (LRT)
  - Bus rapid transit (BRT)





9

## **Project Schedule**





# Public and Agency Coordination

- Communication Tools:
  - Project Identity/Logo
  - Project Website
  - Print and Electronic Media
- Public Outreach Tools:
  - Public Meetings and Hearings
  - Alignment Tours and Community Events
- Stakeholder/Agency Coordination:
  - Technical Advisory Committee (TAC)
  - Stakeholder Advisory Committee (SAC)
  - Citizens Advisory Group (CAG)







11



### **Key Findings**



# **Purpose of Baseline Conditions**

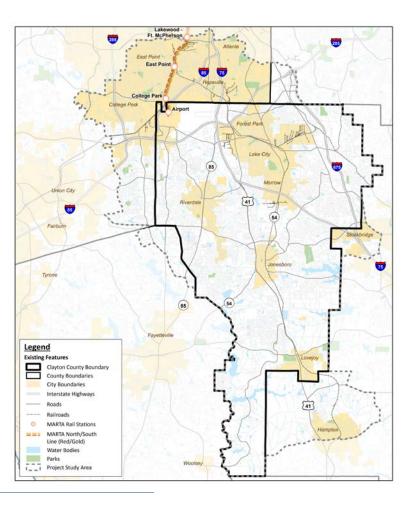
- Collect existing and future conditions data
  - Population and employment
  - Socioeconomic demographics
  - Land use and development patterns
  - Economic development activity and trends
  - Transportation system performance and travel trends
- Data will help:
  - Identify study goals and objectives
  - Determine purpose and need





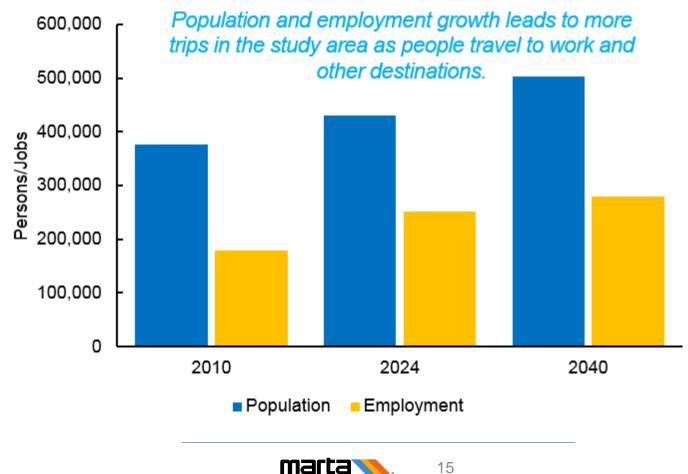
# Study Area

- Incorporated and unincorporated Clayton County
- Portions of DeKalb, Fayette, Fulton, and Henry Counties
- Cities of Atlanta, College Park, East Point, and Hapeville



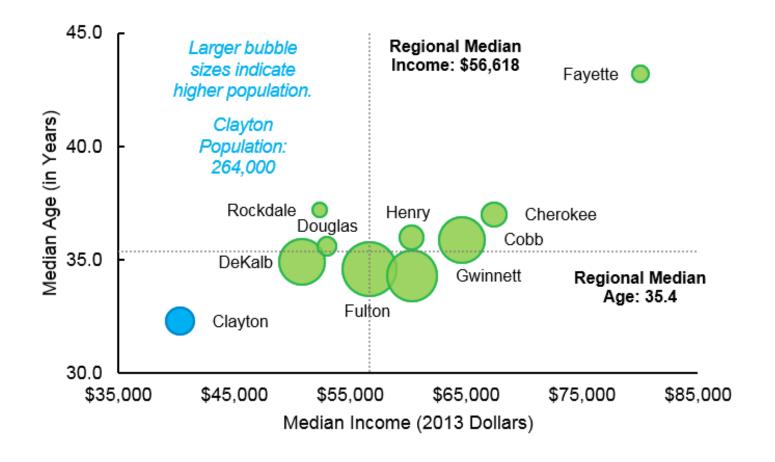


# Socioeconomic/Demographics





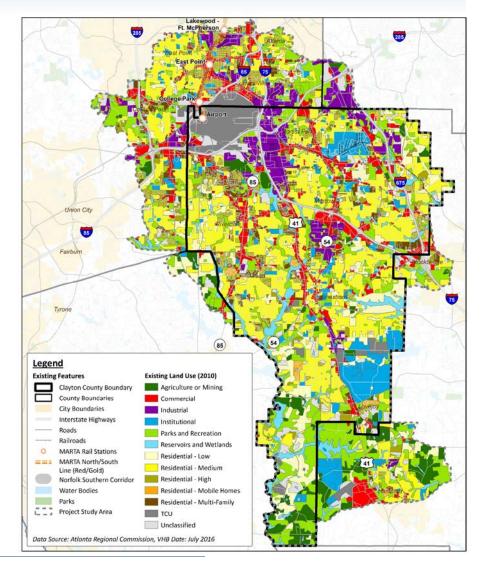
# Socioeconomic/Demographics





# Land Use/ Development

- Mostly low to medium density residential
- Transit supportive land uses and design elements at existing town centers
- Most development occurring in northern portion of study area

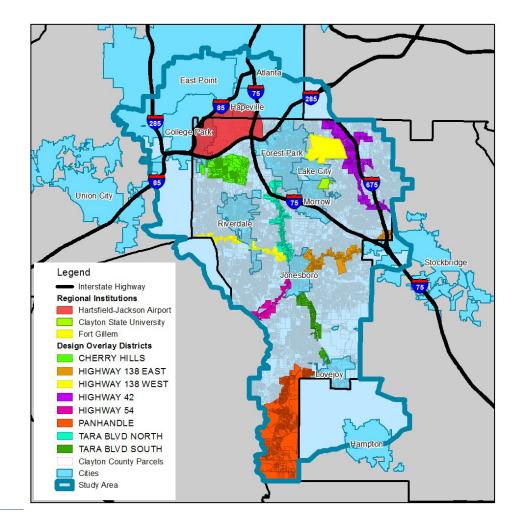




**Marta** Clayton County High Capacity Transit Initiative

## **Economic Development**

- Town Centers
- Fort Gillem
- South Lake Mall/Mt. Zion
- Aerotropolis
- Clayton State University
- Market sector growth targeted:
  - Manufacturing
  - Aerospace & Aviation
  - Logistics/Transportation
  - Bio/Life & Health Services



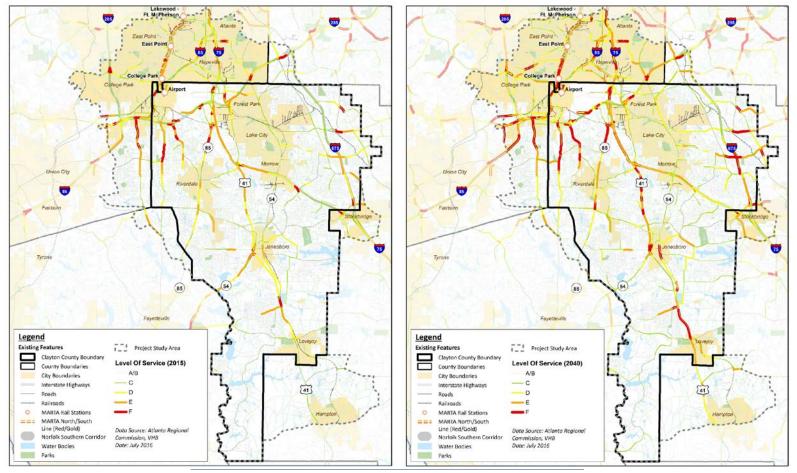


**Marta** Clayton County High Capacity Transit Initiative

### **Transportation System**

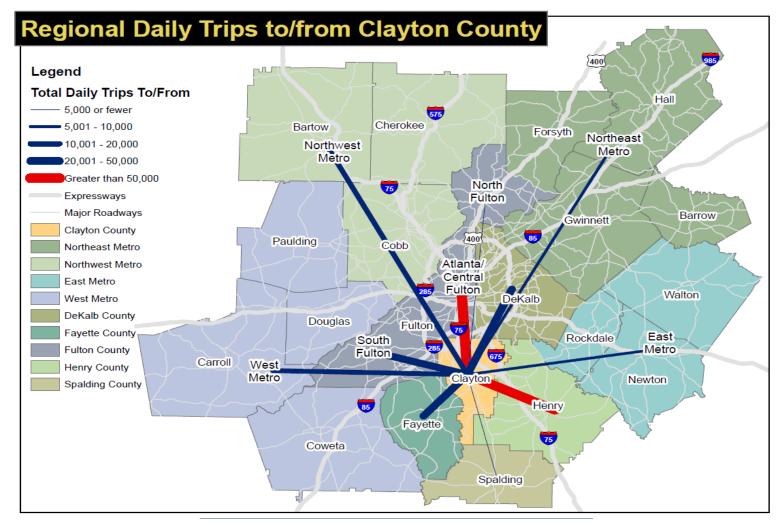
Existing (2015) – Roadway LOS

Future (2040) – Roadway LOS





### **Travel Trends**

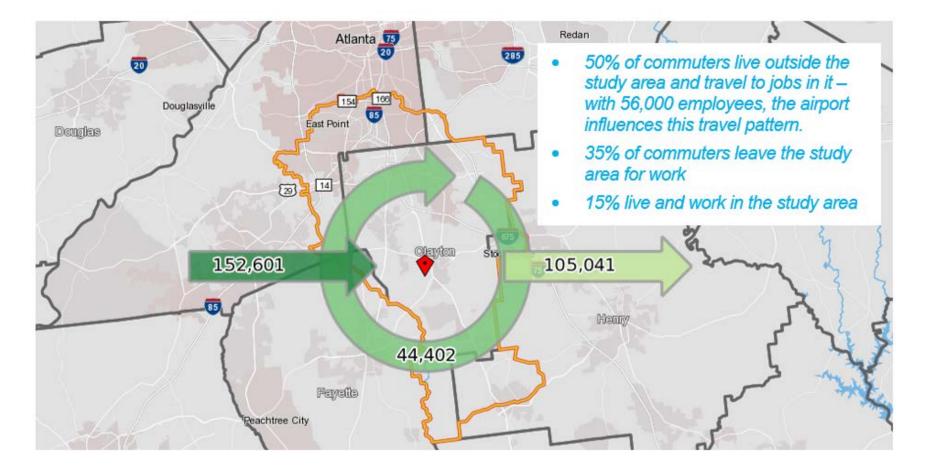




20

**Marta** Clayton County High Capacity Transit Initiative

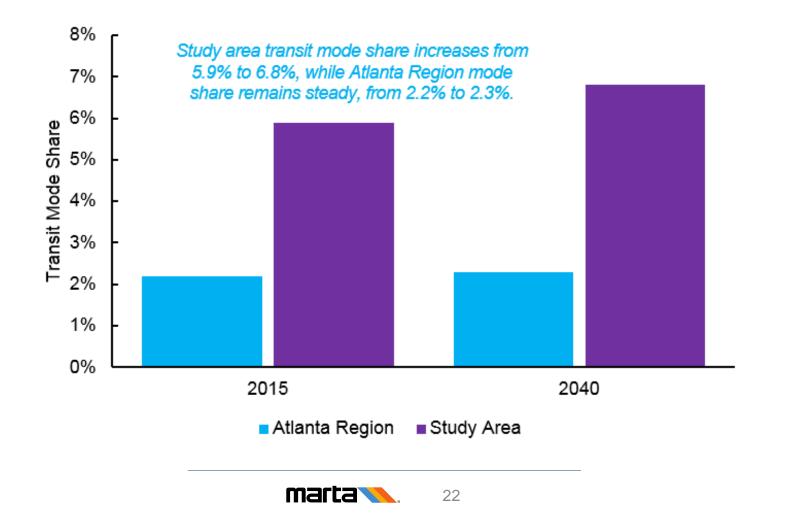
### **Travel Trends**







## **Travel Trends**



# Summary of Key Themes

- Continued population and employment growth
- Increased demand on transportation networks to access jobs
- Increased traffic congestion Tara Blvd, SR85, SR54, SR138 & I-75
- Growing demand for transit for local and regional trips
- Transit supportive development is needed along major corridors
- Most development activity occurring in northern half of County



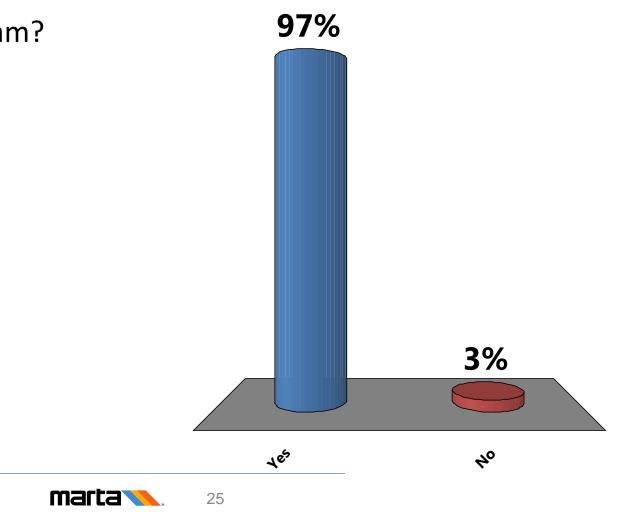


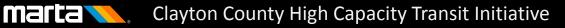




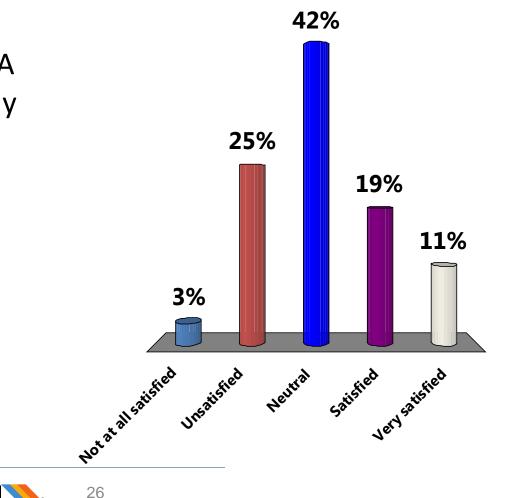
**Marta** Clayton County High Capacity Transit Initiative

- Do you like ice cream?
  - 1. Yes
  - 2. No

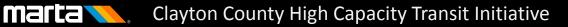




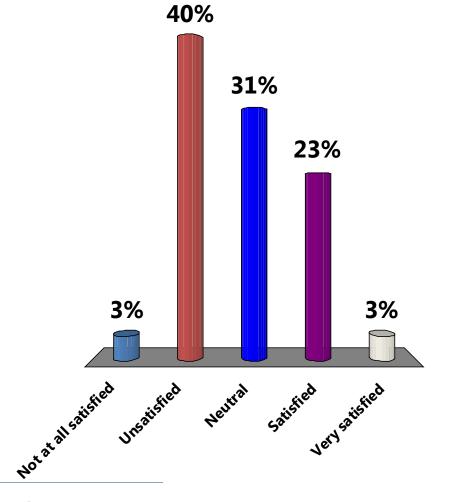
- How satisfied are you with the current MARTA and GRTA transit frequency in the study area?
  - 1. Not at all satisfied
  - 2. Unsatisfied
  - 3. Neutral
  - 4. Satisfied
  - 5. Very satisfied








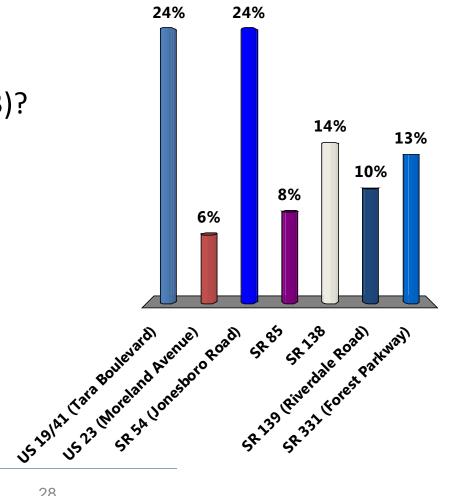
- How satisfied are you with the current MARTA and GRTA transit coverage in the study area?
  - 1. Not at all satisfied
  - 2. Unsatisfied
  - 3. Neutral
  - 4. Satisfied
  - 5. Very satisfied








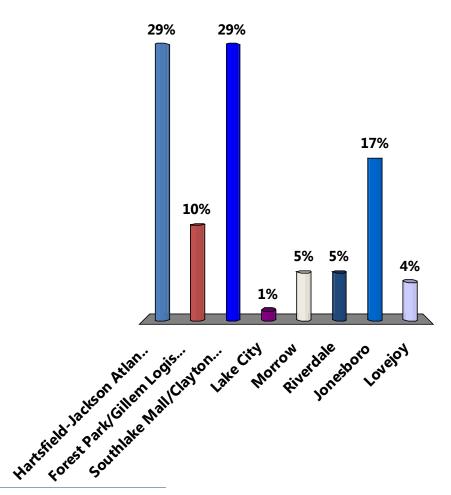
- What are the most important major corridors for improved transit service (choose the top 3)?
  - 1. US 19/41 (Tara Boulevard)
  - US 23 (Moreland Avenue) 2.
  - 3. SR 54 (Jonesboro Road)
  - 4. SR 85
  - 5. SR 138
  - 6. SR 139 (Riverdale Road)
  - 7. SR 331 (Forest Parkway)








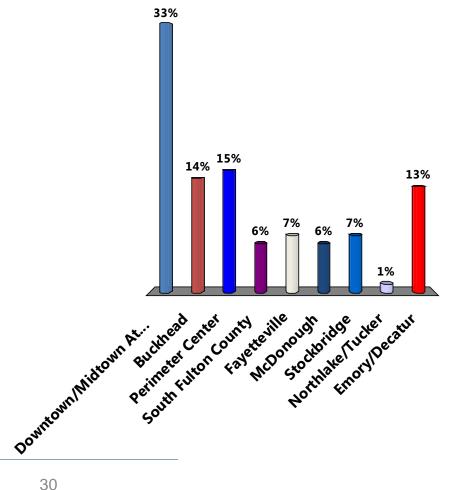
- What do you see as the major destinations in the study area (choose the top 3)?
  - 1. Hartsfield-Jackson Atlanta International Airport
  - 2. Forest Park/Gillem Logistics Center (Old Fort Gillem)
  - 3. Southlake Mall/Clayton State University
  - 4. Lake City
  - 5. Morrow
  - 6. Riverdale
  - 7. Jonesboro
  - 8. Lovejoy








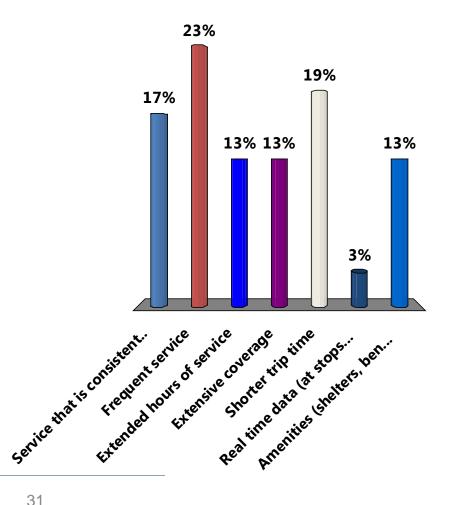
- What do you see as the major destinations in the region (choose the top 3)?
  - 1. Downtown/Midtown Atlanta
  - 2. Buckhead
  - 3. Perimeter Center
  - 4. South Fulton County
  - 5. Fayetteville
  - 6. McDonough
  - 7. Stockbridge
  - 8. Northlake/Tucker
  - 9. Emory/Decatur








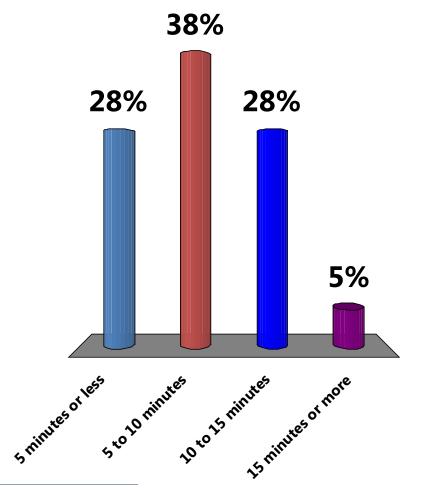
- What is the most important characteristic of transit to you (choose the top two)?
  - 1. Service that is consistently ontime
  - 2. Frequent service
  - 3. Extended hours of service
  - 4. Extensive coverage
  - 5. Shorter trip time
  - 6. Real time data (at stops and on a mobile app)
  - 7. Amenities (shelters, benches, trash cans, etc.)



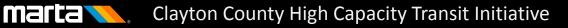




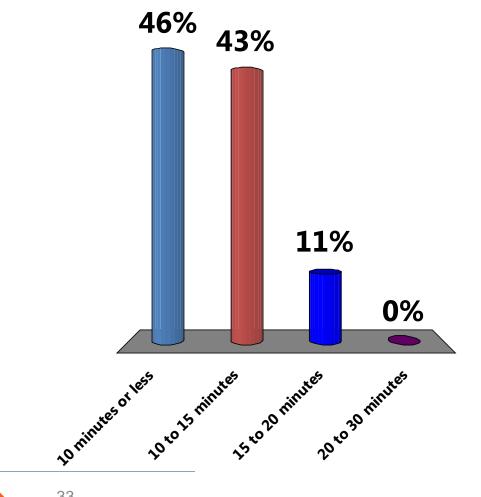
- How long are you willing to walk to access a high capacity transit station?
  - 1. 5 minutes or less
  - 2. 5 to 10 minutes
  - 3. 10 to 15 minutes
  - 4. 15 minutes or more







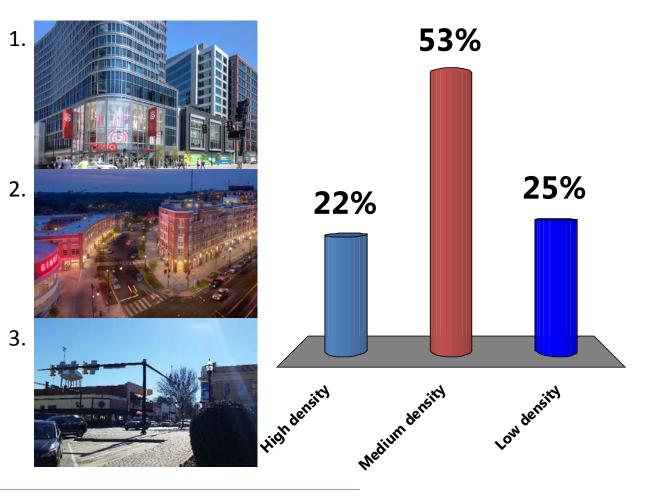
- How long are you willing to wait for a high capacity transit vehicle at a station?
  - 10 minutes or less 1.
  - 2. 10 to 15 minutes
  - 3. 15 to 20 minutes
  - 20 to 30 minutes 4.





**Marta** Clayton County High Capacity Transit Initiative

- What type of development do you support at high capacity transit stations?
  - 1. High density
  - 2. Medium density
  - 3. Low density







#### **Next Steps**



35



## Next Steps

#### Winter 2016 – Spring 2017

- Complete Kick Off Public Meetings
- Continue Data Collection and Analysis
- Develop Purpose and Need
- Identify and Evaluate Potential Transit Alternatives
- Conduct Early Scoping Public and Agency Meetings



# Questions?



